## **Frozen in Time Cave**

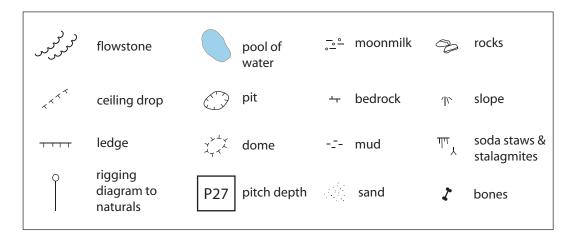
Big Pryor Mountain Carbon County, Montana

Entrance elevation: 7432 feet Surveyed length: 196 feet

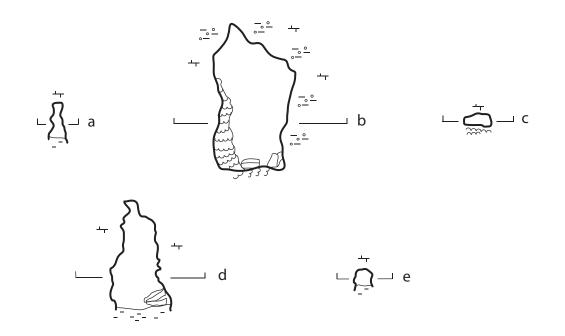
Depth: 82 feet

DistoX survey June 06, 2022 by Alex Fischer and Dustin Kisner Cartography by Dustin Kisner

# Legend

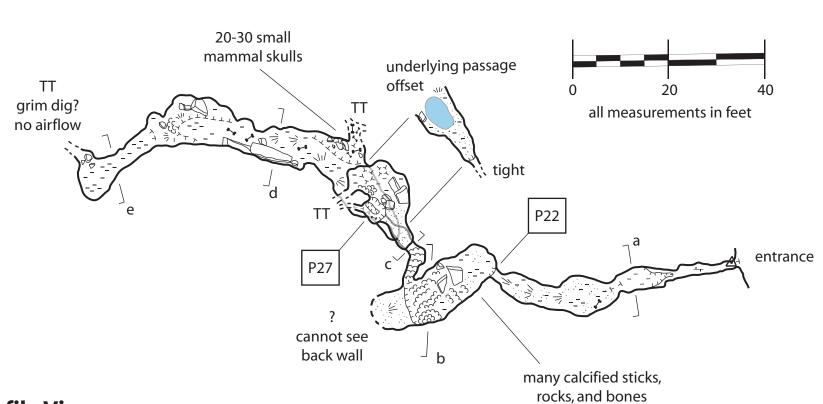


## **Cross Sections**



### **Plan View**

declination 06/2022: 10.3° east of north



True North

#### **Profile View**

looking 270° directly west depth described as feet below entrance elevation (datum)

